Building Massing Renderings

Massing renderings have been prepared to illustrate the potential development profile of Alternatives A and B. Staff identified four locations within the Parkside Plan area as reference points for the renderings:

- City Hall, looking south
- Intersection of Park Place and Park Lane, looking west
- Community Park, looking east
- Park and Ridge, looking northwest

The following images have been prepared for each viewpoint:

- 1) Photograph of existing development as seen from the viewpoint.
- 2) Schematic plan view of Alternative A showing the proposed development as seen from the viewpoint.
- 3) Massing rendering of proposed development in Alternative A as seen from the viewpoint.
- 4) Massing rendering of proposed development in Alternative B as seen from the viewpoint.

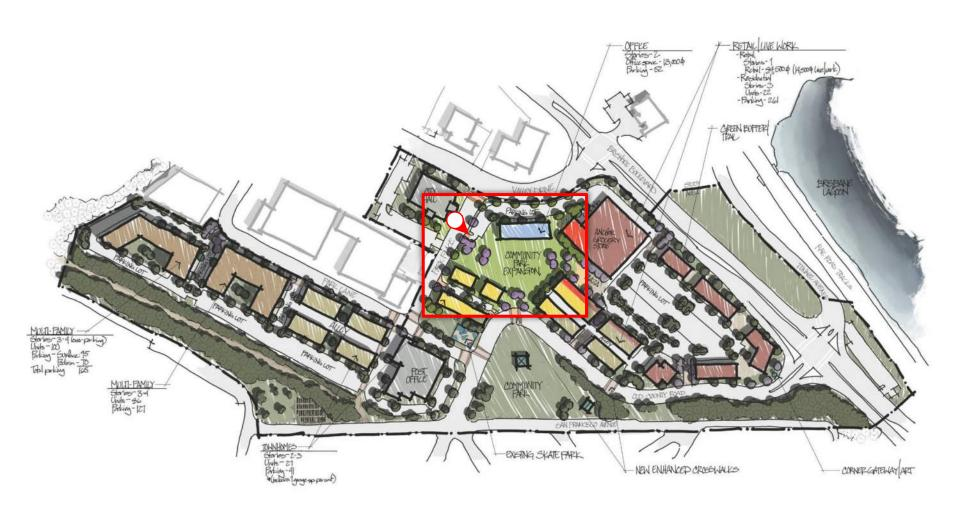


View from City Hall Patio (Looking Southeast)





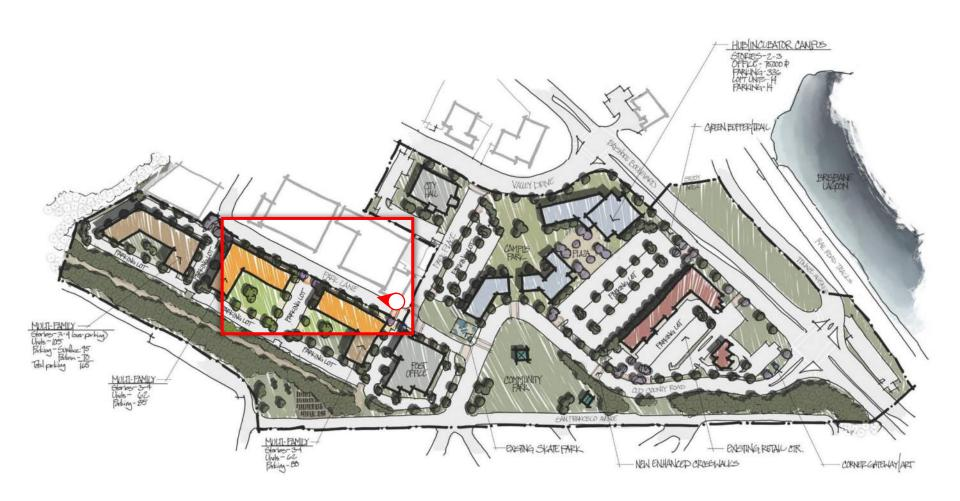
View from City Hall Patio (Looking Southeast)





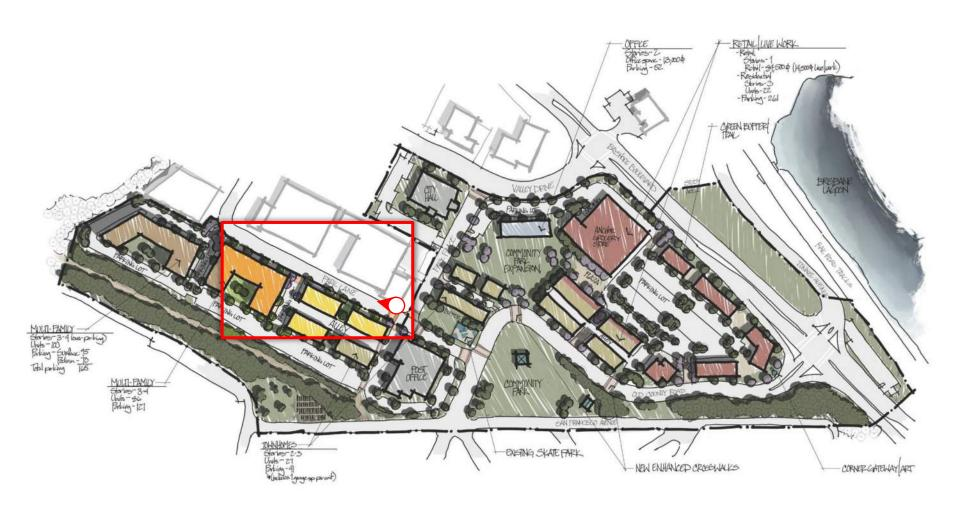


View down Park Lane (Looking West)





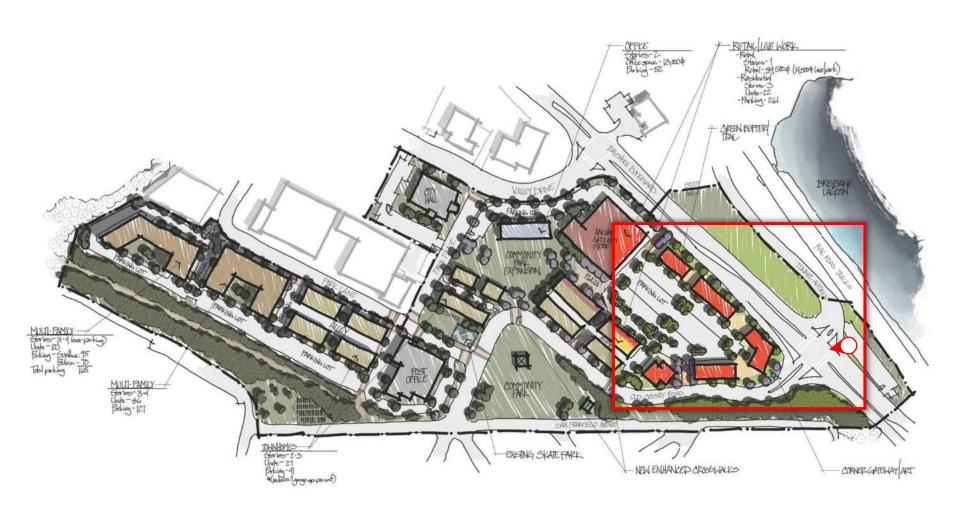
View down Park Lane (Looking West)







View into Brisbane Village (Looking West)







View from the Community Park (Looking North)





View from the Community Park (Looking North)

